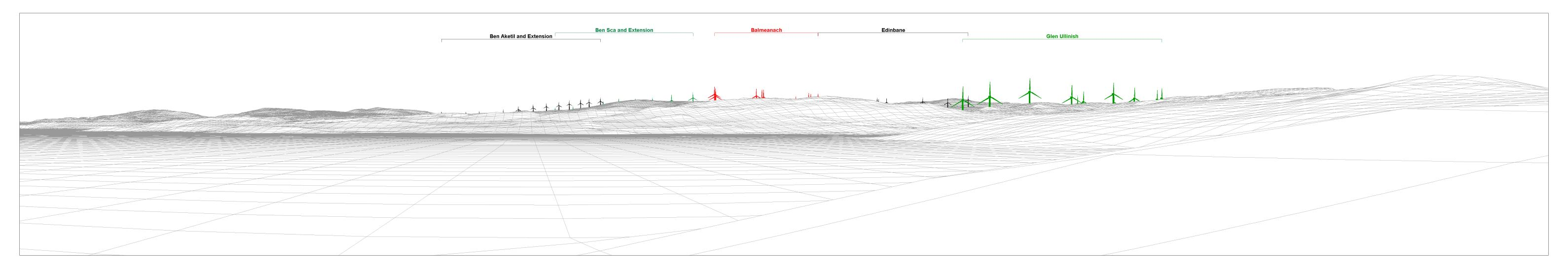


Contains Ordnance Survey data © Crown copyright and database rights (2021) 0100031673. OS OpenData



Wireline drawing - Operational and Consented Developments

 OS reference:
 131716 E 837405 N

 Eye level:
 10.9 mAOD

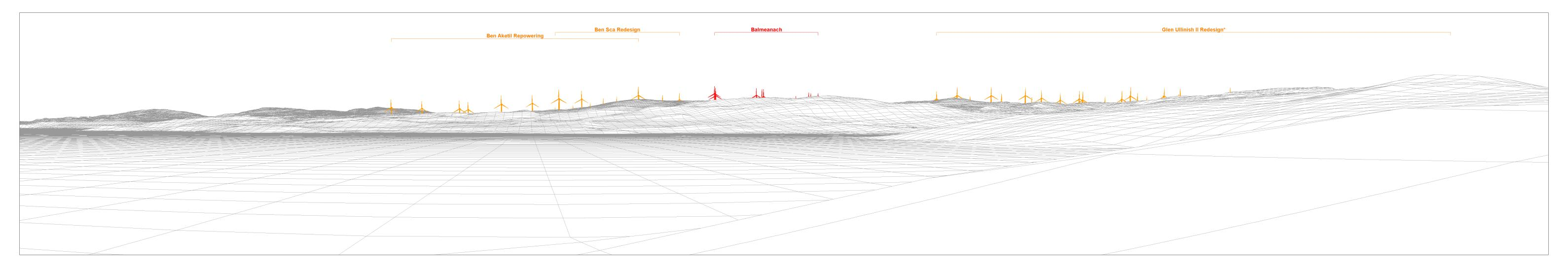
 Direction of view:
 15°

 Nearest turbine:
 8.67 km

Horizontal field of view:90° (cylindrical projection)Principal distance:522 mmPaper size:841 x 297 mm (half A1)Correct printed image size:820 x 130 mm

Legend							
\land	Balmeanach	Operational Wind Farm	\land	Consented Wind Farm	In Planning Wind Farm	\wedge	Scoping Wind Farm

Figure 11.12a Viewpoint CH9: Ullinish Fort (SM930) Balmeanach Wind Farm SEI © Crown copyright, All rights reserved (2023). Licence number 0100031673



Wireline drawing - Proposed Developments

 OS reference:
 131716 E 837405 N

 Eye level:
 10.9 mAOD

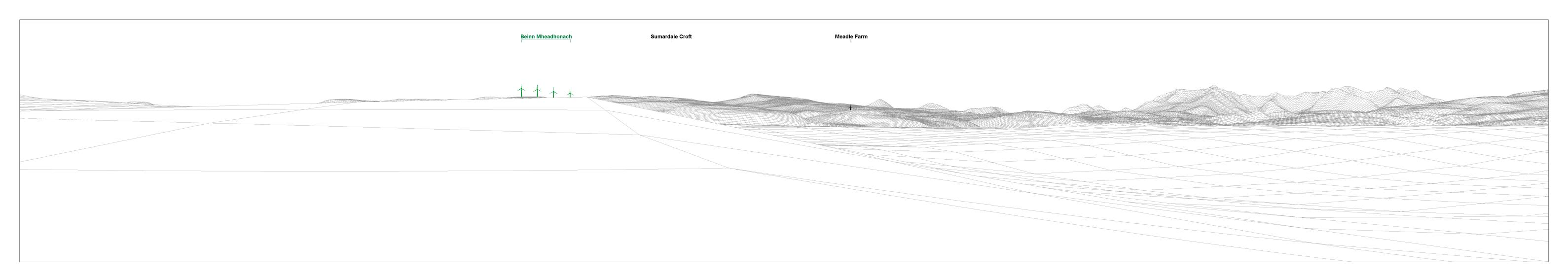
 Direction of view:
 15°

 Nearest turbine:
 8.67 km

Horizontal field of view:90° (cylindrical projection)Principal distance:522 mmPaper size:841 x 297 mm (half A1)Correct printed image size:820 x 130 mm

.egend									
\uparrow	Balmeanach	\land	Operational Wind Farm	\wedge	Consented Wind Farm	\land	In Planning Wind Farm	\land	Scoping Wind Farm

Figure 11.12a Viewpoint CH9: Ullinish Fort (SM930) Balmeanach Wind Farm SEI © Crown copyright, All rights reserved (2023). Licence number 0100031673



Wireline drawing - Operational and Consented Developments

 OS reference:
 131716 E 837405 N

 Eye level:
 10.9 mAOD

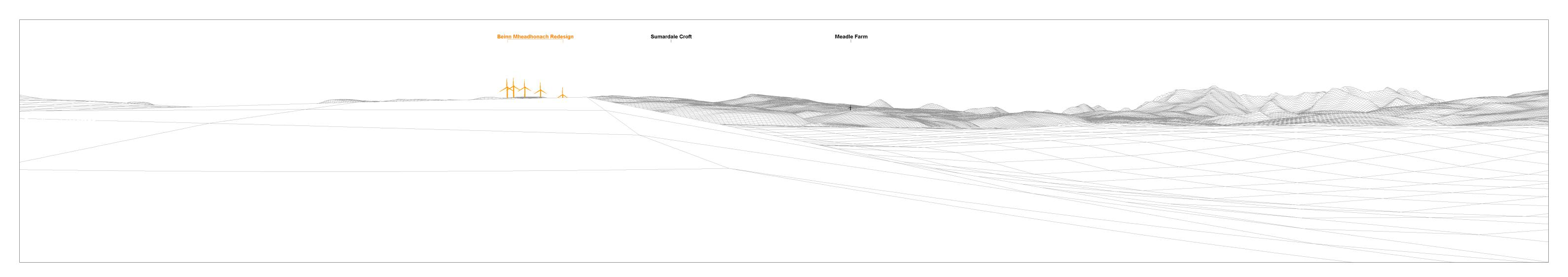
 Direction of view:
 105°

 Nearest turbine:
 8.67 km

Horizontal field of view:90° (cylindrical projection)Principal distance:522 mmPaper size:841 x 297 mm (half A1)Correct printed image size:820 x 130 mm

Legend								*
\uparrow	Balmeanach	\land	Operational Wind Farm	\wedge	Consented Wind Farm	In Planning Wind Farm	Scoping Wind Farm	e E

Figure 11.12b Viewpoint CH9 Ullinish Fort (SM930) Balmeanach Wind Farm SEI © Crown copyright, All rights reserved (2023). Licence number 0100031673



Wireline drawing - Proposed Developments

 OS reference:
 131716 E 837405 N

 Eye level:
 10.9 mAOD

 Direction of view:
 105°

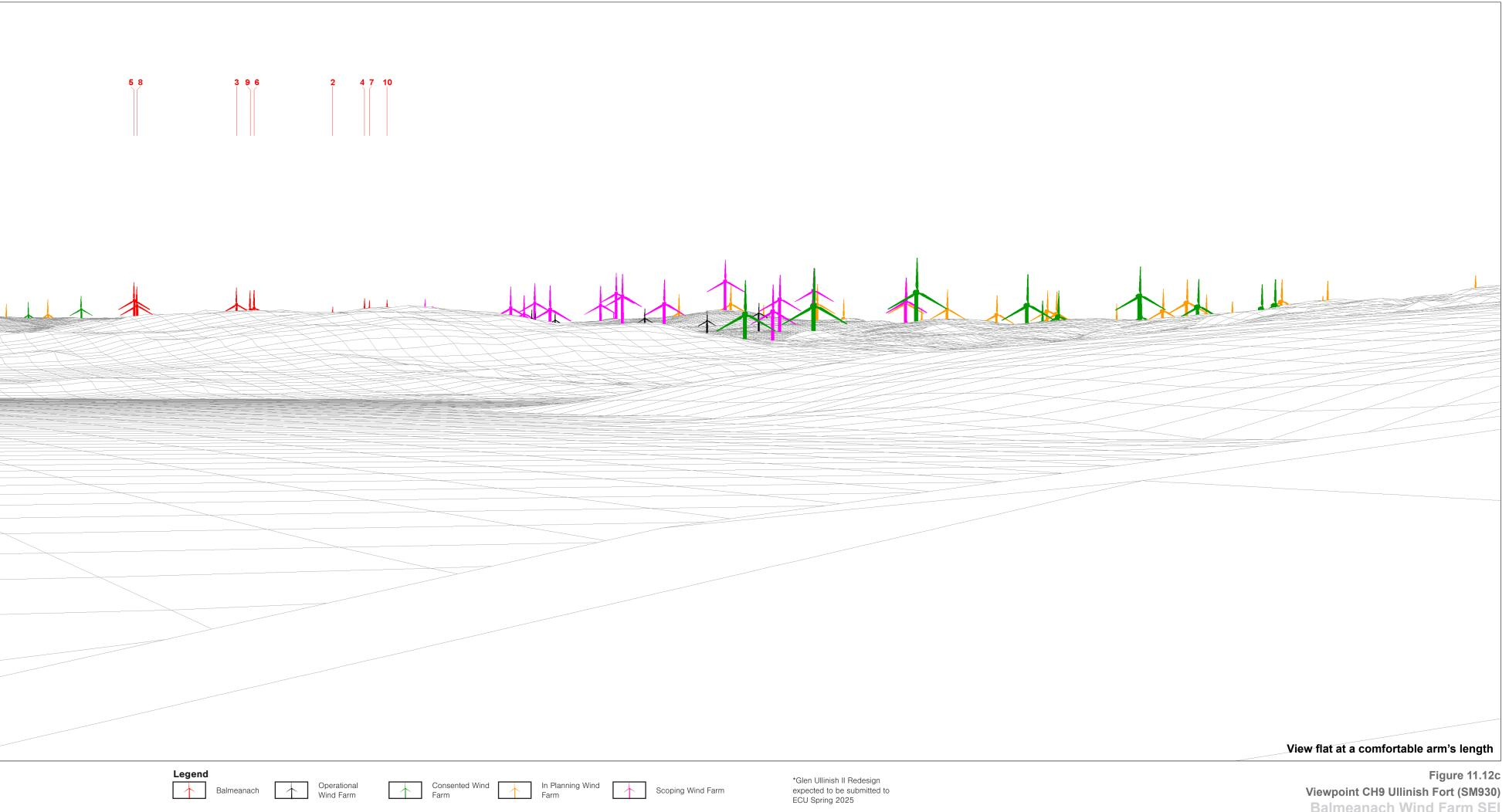
 Nearest turbine:
 8.67 km

Horizontal field of view:90° (cylindrical projection)Principal distance:522 mmPaper size:841 x 297 mm (half A1)Correct printed image size:820 x 130 mm

Legend							*
\uparrow	Balmeanach	Operational Wind Farm	Consented Wind Farm	\uparrow	In Planning Wind Farm	Scoping Wind Farm	e E

Figure 11.12b Viewpoint CH9 Ullinish Fort (SM930) Balmeanach Wind Farm SEI © Crown copyright, All rights reserved (2023). Licence number 0100031673

Wireline drawing			
DS reference: 131716 E 837405 N Eye level: 10.9 mAOD Direction of view: 15° Nearest turbine: 8.67 km	Principal distance: 812.5	< 297 mm (half A1)	



Balmeanach Wind Farm SEI © Crown copyright, All rights reserved (2023). Licence number 0100031673