

© Crown copyright [and database rights] (2023) 0100031673 OS OpenData.

© This drawing and its content are the copyright of SLR Consulting Ltd and may not be reproduced or amended except by prior written permission. SLR Consulting Ltd accepts no liability for any amendments made by other persons



Viewpoint 13: A87 road near Cuidrach

Distance to nearest turbine: 11.90km Came

Camera: Nikon Z 6II Foo

Focal length: 50mm vertical (27°) x 28mm horizontal (65.5°)

IMAGES FOR LANDSCAPE ASSESSMENT

Camera height: 1.5m

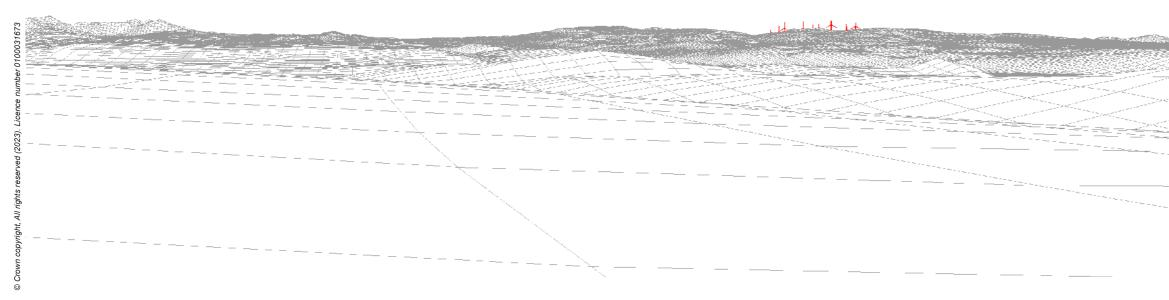
Date: 01/10/2019

Time: 08:22



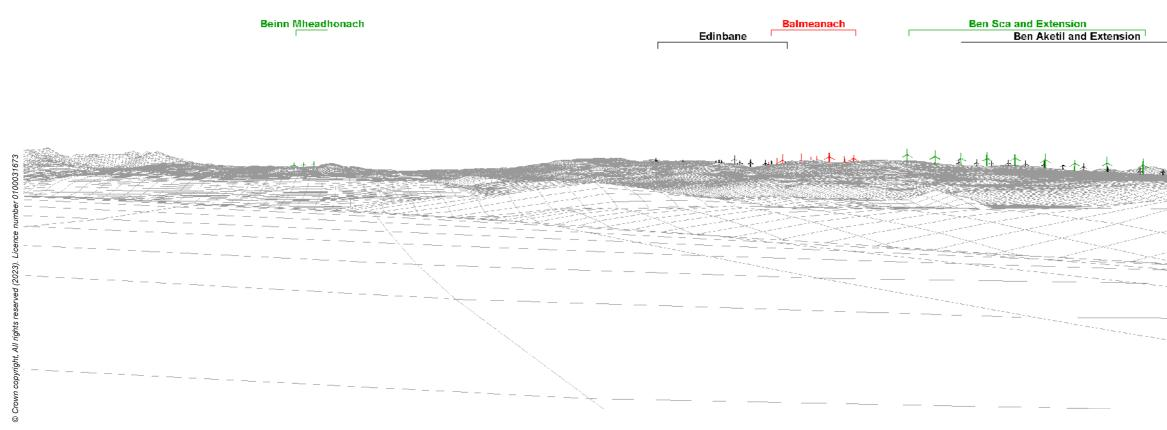
Viewpoint 13: Wireline overlay





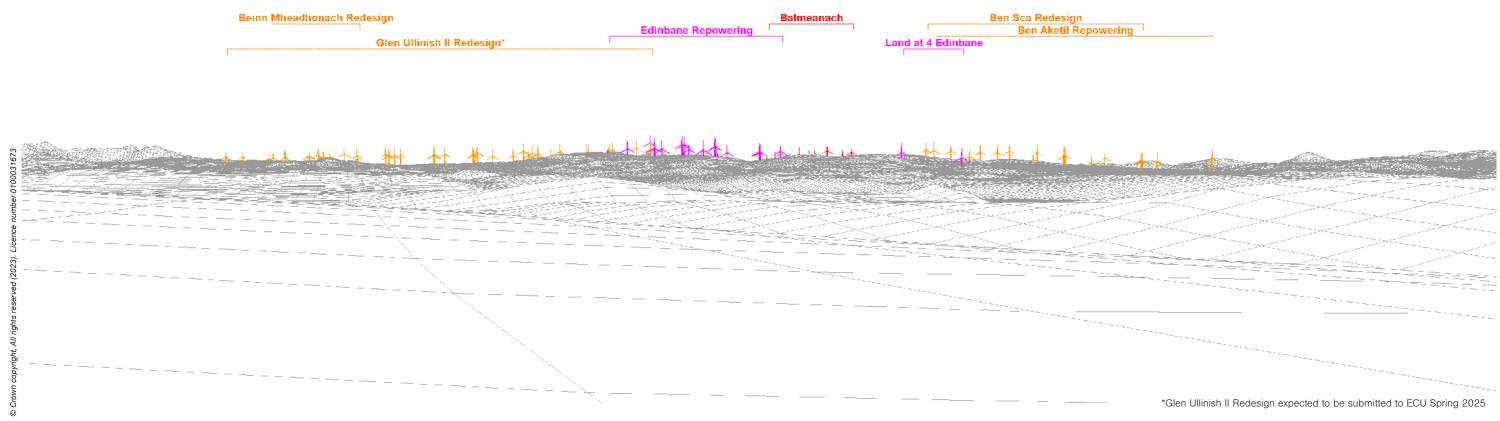


Viewpoint 13: Cumulative Wireline: Operational and Consented. Balmeanach turbines in red, operational in black and consented in green.





Viewpoint 13: Cumulative Wireline: Proposed. Balmeanach turbines in red, In Planning in orange and scoping in pink.





Viewpoint 13: A87 road near Cuidrach

When viewed at a comfortable arm's length (approx. 500mm), this printed image is representative of our detailed central vision, but is not representative of scale and distance.

IMAGES FOR VISUAL IMPACT ASSESSMENT

Camera height: 1.5m

Date: 01/10/2019

Time: 08:22



Viewpoint 13: A87 road near Cuidrach This image should be viewed at a comfortable arm's length (approx. 500mm).

IMAGES FOR VISUAL IMPACT ASSESSMENT

Camera height: 1.5m

Date: 01/10/2019

Time: 08:22