

© Crown copyright [and database rights] (2024) 0100031673 OS OpenData © NatureScot. © Crown copyright and database right (2025) © This drawing and its content are the copyright of SLR Consulting Ltd and may not be reproduced or amended except by prior written permission. SLR Consulting Ltd accepts no liability for any amendments made by other persons



Viewpoint 7: Macleod's Table North/ Healabhal Mhòr

Distance to nearest turbine: 11.15km

turbine: 11.15km Camera: Nikon Z 6II

Focal length: 50mm vertical (27°) x 28mm horizontal (65.5°)

IMAGES FOR LANDSCAPE ASSESSMENT

Camera height: 1.5m

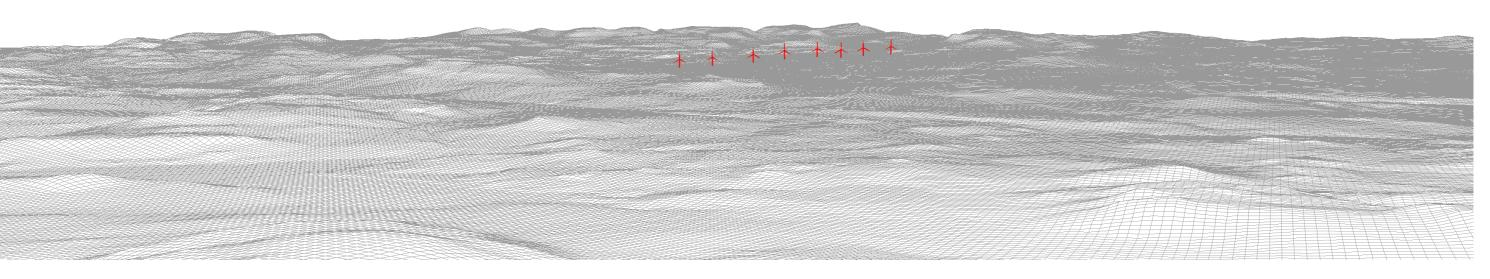
Date: 02/10/2019

Time: 11:51



Viewpoint 7: Wireline overlay

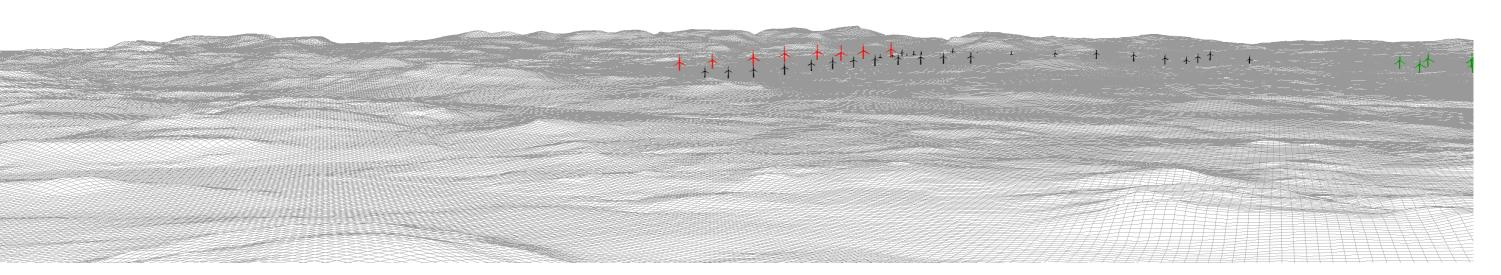
9 8 7 6 5 4 3 2 | | | | | | |





Viewpoint 7: Cumulative Wireline: Operational and Consented. Ben Sca Redesign turbines in red, operational in black and consented in green.

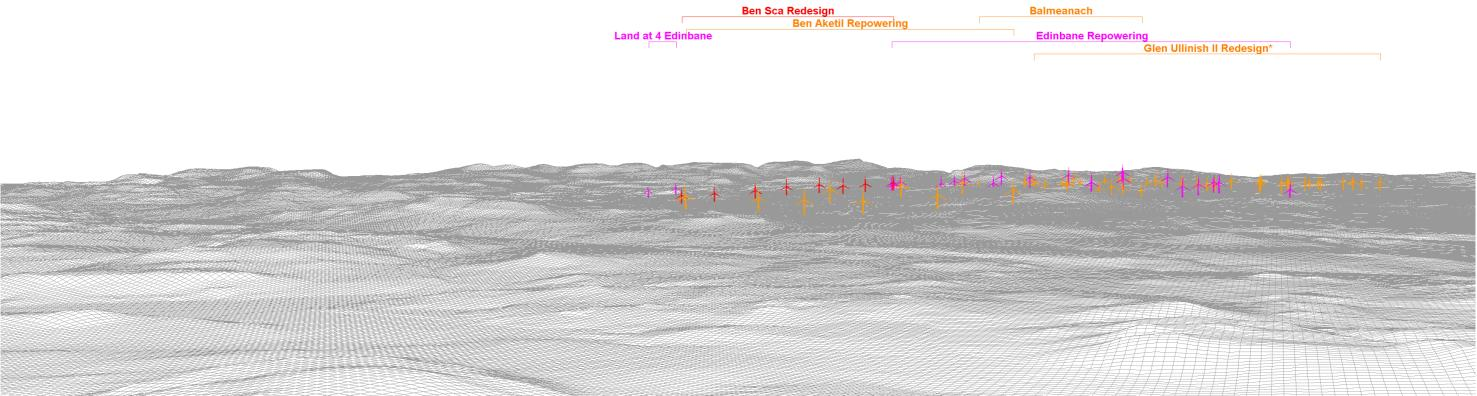
Ben Sca Redesign Ben Aketil and Exte	nsion	
		Edinbane



Glen Ullinish



Viewpoint 7: Cumulative Wireline: Proposed. Ben Sca Redesign turbines in red, In Planning in orange and scoping in pink.





When viewed at a comfortable arm's length (approx. 500mm), this printed image is representative of our detailed central vision, but is not representative of scale and distance.

IMAGES FOR VISUAL IMPACT ASSESSMENT

Camera height: 1.5m

Date: 02/10/2019

Time: 11:51



Viewpoint 7: Macleod's Table North/ Healabhal Mhòr This image should be viewed at a comfortable arm's length (approx. 500mm).

IMAGES FOR VISUAL IMPACT ASSESSMENT

Camera height: 1.5m

Date: 02/10/2019

Time: 11:51