

© Crown copyright [and database rights] (2024) 0100031673 OS OpenData © NatureScot. © Crown copyright and database right (2025)

© This drawing and its content are the copyright of SLR Consulting Ltd and may not be reproduced or amended except by prior written permission. SLR Consulting Ltd accepts no liability for any amendments made by other persons



© Crown copyright, All rights reserved (2025,

Viewpoint 18: Ben Tianavaig

Distance to nearest turbine: 18.92km Camera: Nikon Z 6II Focal length: 50mm vertical (27°) x 28mm horizontal (65.5°)

IMAGES FOR LANDSCAPE ASSESSMENT


Camera height: 1.5m

Date: 28/08/2019

Time: 12:09




Viewpoint 18: Wireline overlay






Viewpoint 18: Cumulative Wireline: Operational and Consented. Ben Sca Redesign turbines in red, operational in black and consented in green.







Viewpoint 18: Cumulative Wireline: Proposed. Ben Sca Redesign turbines in red, In Planning in orange and scoping in pink.





Viewpoint 18: Ben Tianavaig

Distance to nearest turbine: 18.92km Camera: Nikon Z 6II Focal length: 50mm

When viewed at a comfortable arm's length (approx. 500mm), this printed image is representative of our detailed central vision, but is not representative of scale and distance.

IMAGES FOR VISUAL IMPACT ASSESSMENT

Camera height: 1.5m

Date: 28/08/2019

Time: 12:09



Viewpoint 18: Ben Tianavaig This image should be viewed at a comfortable arm's length (approx. 500mm).

Distance to nearest turbine: 18.92km Camera: Nikon Z 6II Focal length: 75mm

IMAGES FOR VISUAL IMPACT ASSESSMENT

Camera height: 1.5m

Date: 28/08/2019

Time: 12:09