


405.064982.00001.0162.0 Visuals Cover Pages SEI

© This drawing and its content are the copyright of SLR Consulting Ltd and may not be reproduced or amended except by prior written permission. SLR Consulting Ltd accepts no liability for any amendments made by other persons. Contains Ordnance Survey data © Crown copyright and database rights (2025) AC000808122. OS OpenData



Nearest turbine: 25.82 km

Correct printed image size: 820 x 130 mm

Date and time:



Ben Sca Redesign Wind Farm - EIA © Crown copyright, All rights reserved (2023). Licence number 0100031673

	Julia and Anna anna anna anna anna anna anna	
Wireline drawing		

 OS reference:
 146068 E 825215 N


 Eye level:
 943.5 mAOD

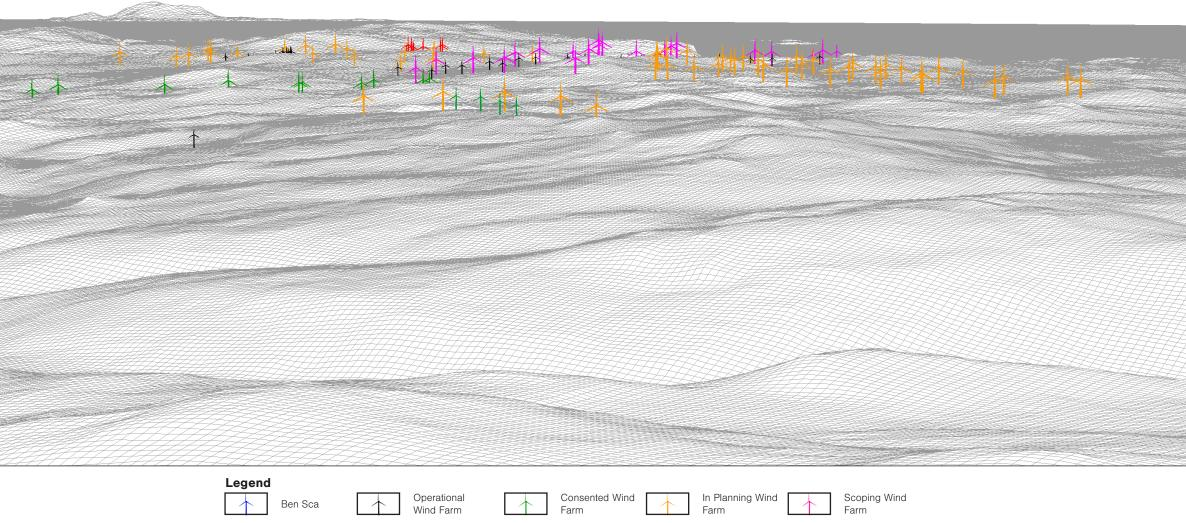
 Direction of view:
 330°

 Nearest turbine:
 25.82 km

Horizontal field of view:53.5° (planar projection)Principal distance:812.5 mmPaper size:841 x 297 mm (half A1) Correct printed image size: 820 x 260 mm


Camera:0Lens:0Camera height:1.5 m Date and time:





View flat at a comfortable arm's length

Viewpoint 16: Bruach na Frithe Ben Sca Redesign Wind Farm - EIA © Crown copyright, All rights reserved (2023). Licence number 0100031673



 OS reference:
 146068 E 825215 N

 Eye level:
 943.5 mAOD

 Direction of view:
 330°

 Nearest turbine:
 25.82 km

Principal distance:522 mmPaper size:841 x 297 mm (half A1)Correct printed image size:820 x 130 mm

Camera:Nikon Z 6Lens:50mm f/1Camera height:1.5 m Nikon Z 6II 50mm f/1.4f

Viewpoint 16: Bruach na Frithe Ben Sca Redesign Wind Farm - EIA © Crown copyright, All rights reserved (2023). Licence number 0100031673