



Contains Ordnance Survey data © Crown copyright and database rights (2025) AC000808122. OS OpenData






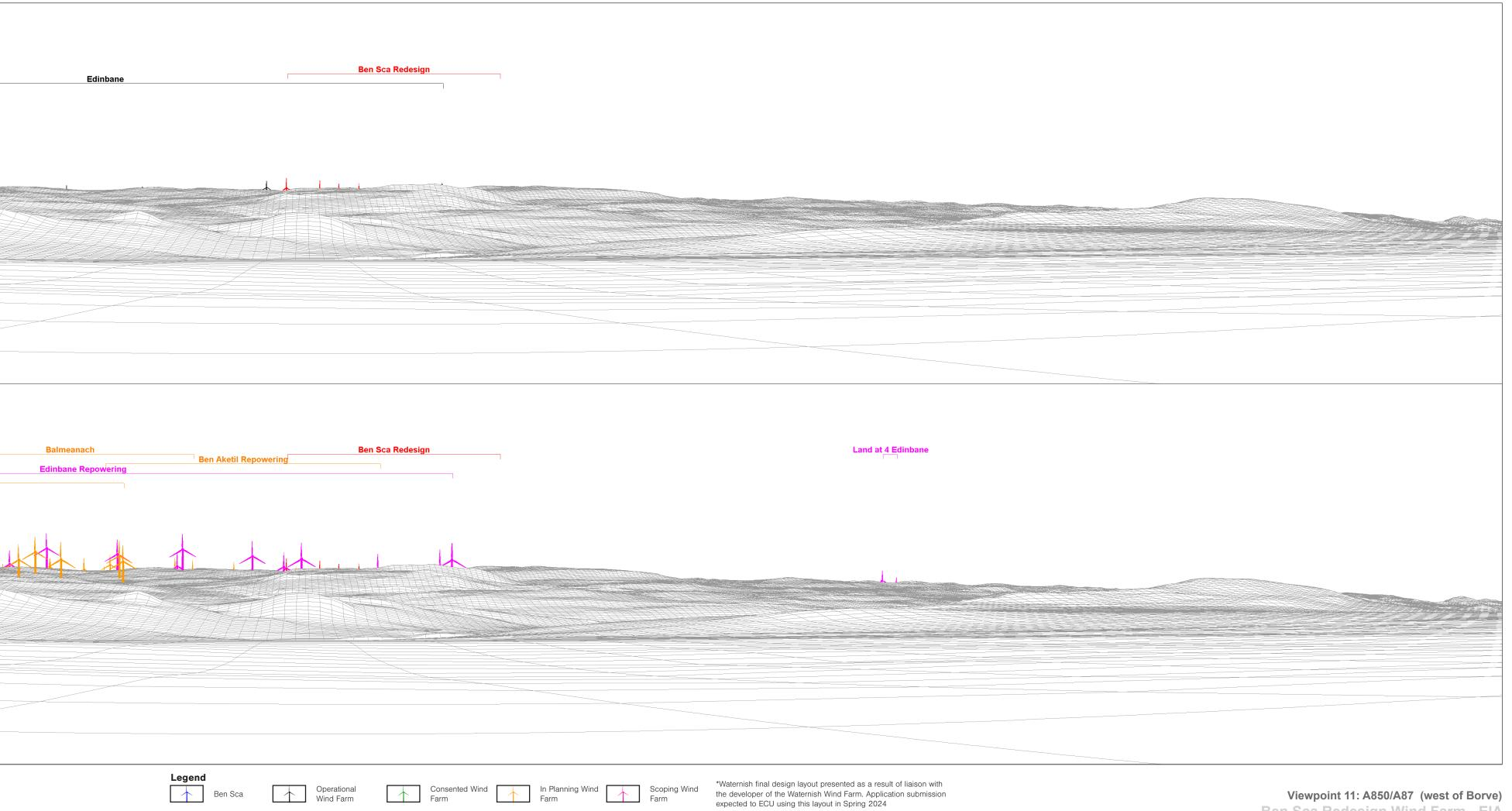
Mireline drawing - Operational and Consented Developments	Wireline drawin DS reference: Eye level: Direction of view:	ng - Proposed Developments 144292 E 848129 N 66.5 mAOD	Horizontal field of view: Principal distance: Paper size:	90° (cylindrical projection) 522 mm 841 x 297 mm (half A1)	Camera: 0 Lens: 0 Camera height: 1.5 m	
Wireline drawing - Operational and Consented Developments				Glen Ullinish II Redesigi	1*	
	Wireline drawin	ng - Operational and Consente	d Developments			

Camera height: 1.5 m Date and time:

Correct printed image size: 820 x 130 mm

Nearest turbine: 10.82 km





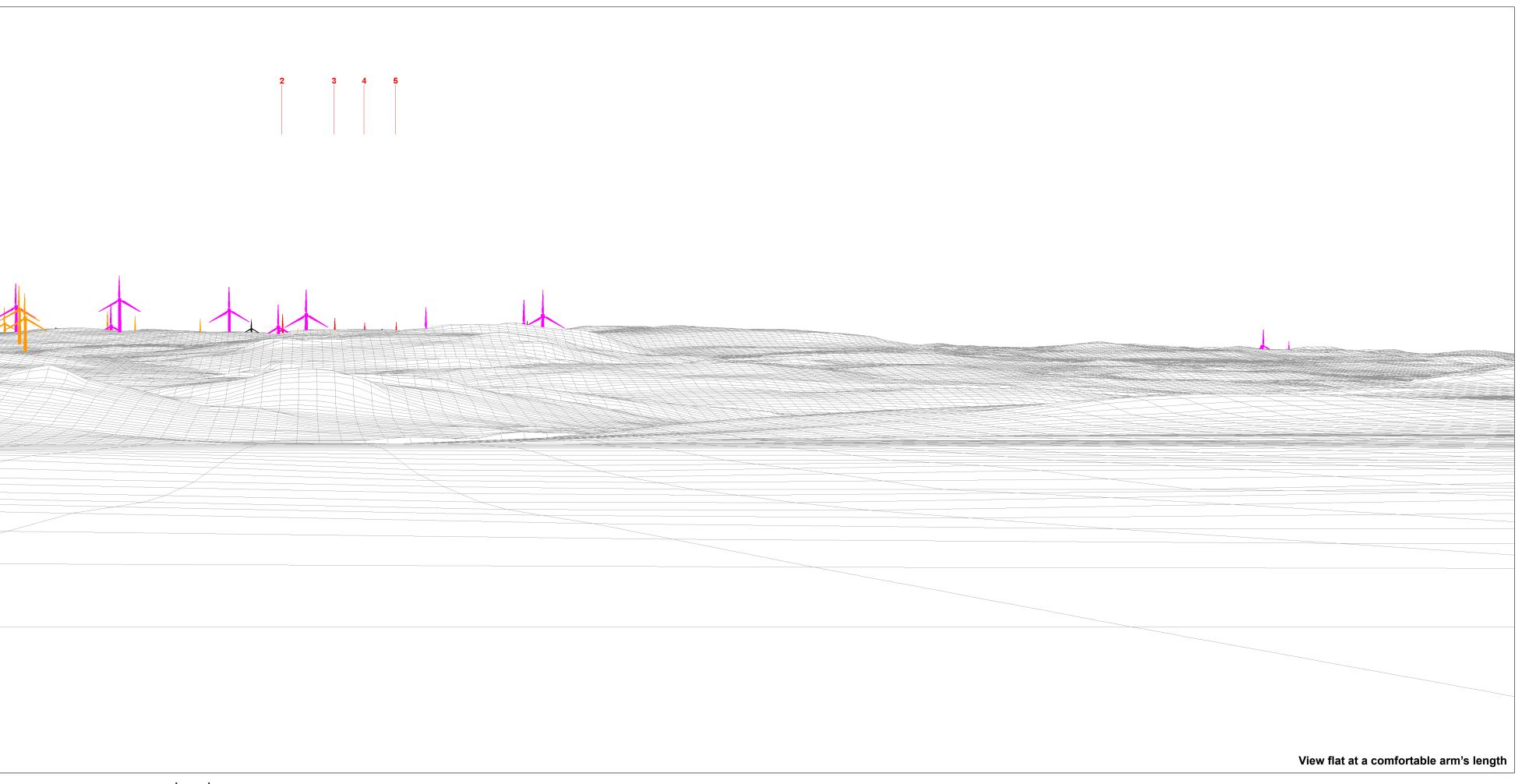
Wireline drawing

**OS reference:** 144292 E 848129 N 66.5 mAOD Eye level: Direction of view: 270° Nearest turbine: 10.82 km

**Horizontal field of view:** 53.5° (planar projection) Principal distance: Paper size: Correct printed image size: 820 x 260 mm

812.5 mm 841 x 297 mm (half A1)

Camera: 0 Lens: 0 Camera height: 1.5 m Date and time:




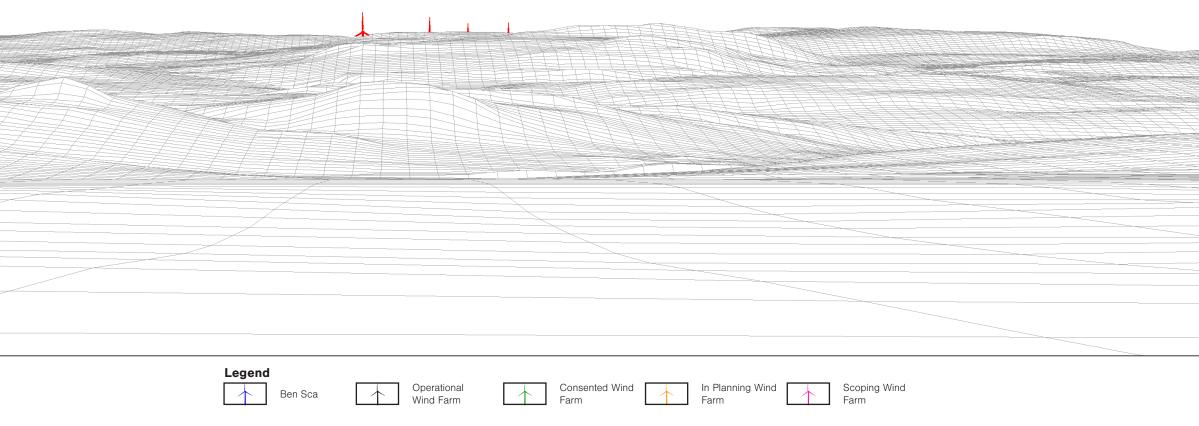


Viewpoint 11: A850/A87 (west of Borve) Ben Sca Redesign Wind Farm - EIA © Crown copyright, All rights reserved (2023). Licence number 0100031673

Application Layout			ıt			
Application Layout	Application Layout					
Application Layout	Application Layout					
		Application Lay	yout			
		2 martine				







Viewpoint 11: A850/A87 (west of Borve) Ben Sca Redesign Wind Farm - EIA © Crown copyright, All rights reserved (2023). Licence number 0100031673