


11223.00001.0401.0 VP Location Plan NS

© This drawing and its content are the copyright of SLR Consulting Ltd and may not be reproduced or amended except by prior written permission. SLR Consulting Ltd accepts no liability for any amendments made by other persons. Contains Ordnance Survey data © Crown copyright and database rights (2021) 0100031673. OS OpenData

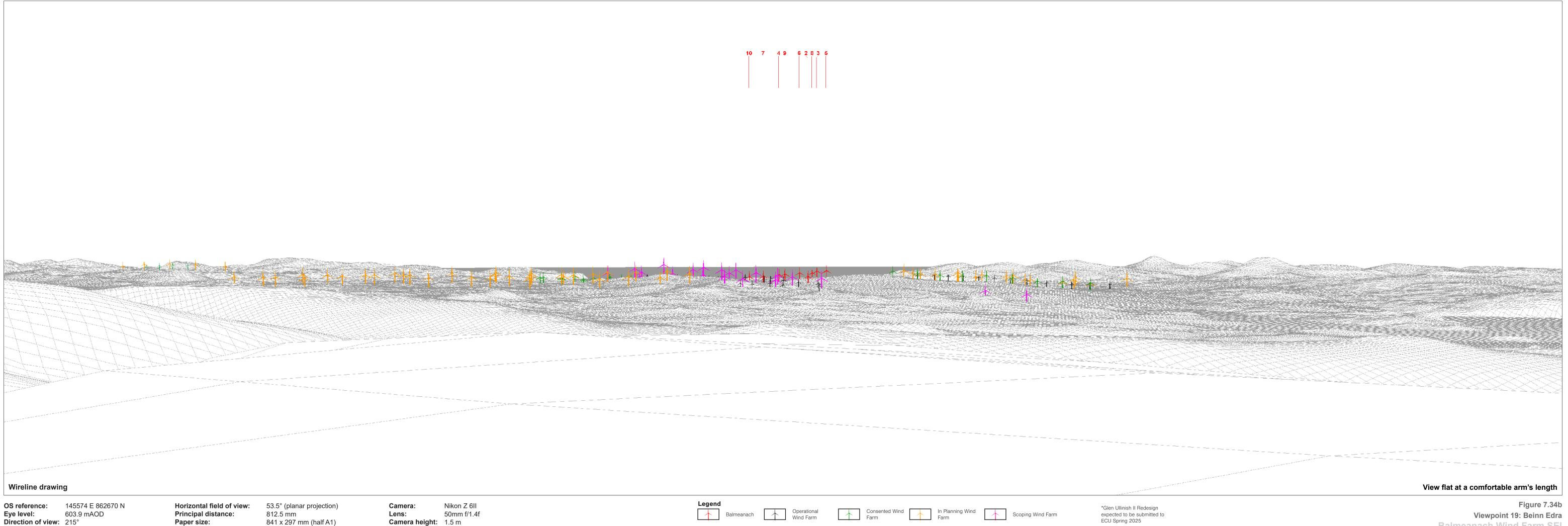


Glen Ullinish	Balmeanach	Ben Sca and Extension
	Edinbane	Ben Aketil and Extension



	Balme	anach
	Edinbane Repowering	
h II Redesign*		

© Crown copyright, All rights reserved (2023). Licence number 0100031673



Direction of view: 215° Nearest turbine: 18.82 km Paper size: Correct printed image size: 820 x 260 mm

812.5 mm 841 x 297 mm (half A1)

Camera height: 1.5 m **Date and time:** 01/10/2019 10:28

Balmeanach Wind Farm SEI © Crown copyright, All rights reserved (2023). Licence number 0100031673



 OS reference:
 145574 E 862670 N

 Eye level:
 603.9 mAOD

 Direction of view:
 215°

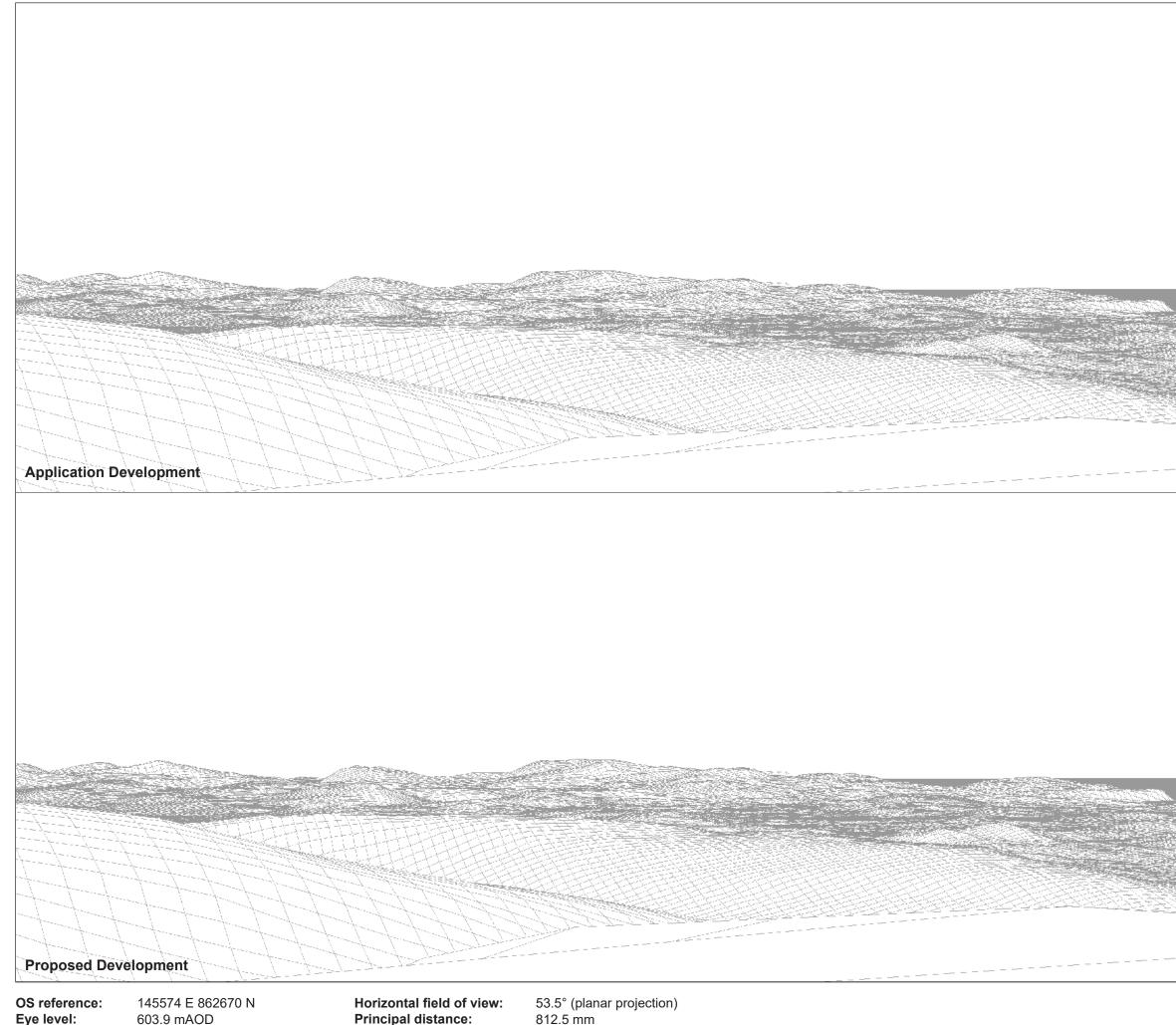
 Nearest turbine:
 18.82 km

Horizontal field of view: 53.5° (planar projection) Principal distance: Paper size: Correct printed image size: 820 x 260 mm

812.5 mm 841 x 297 mm (half A1)

Nikon Z 6II 50mm f/1.4f Camera: Lens: Camera height: 1.5 m Date and time: 01/10/2019 10:28

Figure 7.34c Viewpoint 19: Beinn Edra © Crown copyright, All rights reserved (2023). Licence number 0100031673



OS reference:145574 E 862670Eye level:603.9 mAODDirection of view:215°Nearest turbine:18.82 km

Horizontal field of view:53.5° (planar projection)Principal distance:812.5 mmPaper size:841 x 297 mm (half A1)Correct printed image size:820 x 260 mm

10 7 49 82835 1

10 7 49 62835

 Legend
 Mananach
 Operational Wind Farm
 Consented Wind
 In Planning Wind
 Scoping Wind Farm
 "Glen Ulinish II Redesign expected to be submitted to Expend to be predicted by the planning Wind




Figure 7.34d Viewpoint 19: Beinn Edra Balmeanach Wind Farm SEI