


11223.00001.0401.0 VP Location Plan NS

© This drawing and its content are the copyright of SLR Consulting Ltd and may not be reproduced or amended except by prior written permission. SLR Consulting Ltd accepts no liability for any amendments made by other persons. Contains Ordnance Survey data © Crown copyright and database rights (2021) 0100031673. OS OpenData



OS reference: 119923 E 850878 N Eye level: 57.2 mAOD Direction of view: 110° Nearest turbine: 14.26 km

Horizontal field of view: 90° (cylindrical projection) Principal distance: Paper size: Correct printed image size: 820 x 130 mm


522 mm 841 x 297 mm (half A1)

Camera: Nikon D750 Lens: 50mm F1.8 Camera height: 1.5 m Date and time: 01/03/023 18:12

Sca and Extension	Balmeanach			Beinn Mheadhonach	Sumardale Croft	Meadle Farm
Ben	Aketil and Extension		Glen Ullinish		Ι	I
	Edinbane					
		I				
				~		
						and the second secon



Figure 7.29a Viewpoint 14: Totaig © Crown copyright, All rights reserved (2023). Licence number 0100031673



119923 E 850878 N OS reference: Eye level: 57.2 mAOD Direction of view: 110° Nearest turbine: 14.26 km

Horizontal field of view: 90° (cylindrical projection) Principal distance: Paper size: Correct printed image size: 820 x 130 mm

522 mm 841 x 297 mm (half A1)

Camera: Nikon D750 50mm F1.8 Lens: Camera height: 1.5 m Date and time: 01/03/023 18:12

a Redesign	Balmeanach	
	Ben Aketil Repowering	
	Edinbane Repowering	
	Glen Ullinish II Redesign*	







*Glen Ullinish II Redesign expected to be submitted to ECU Spring 2025

Figure 7.29a Viewpoint 14: Totaig Balmeanach Wind Farm SEI

Wireline drawing

119923 E 850878 N OS reference: Eye level: 57.2 mAOD Direction of view: 110° Nearest turbine: 14.26 km

Horizontal field of view: 53.5° (planar projection) Principal distance: Paper size: Correct printed image size: 820 x 260 mm

812.5 mm 841 x 297 mm (half A1)


Nikon D750 Camera: Lens: 50mm F1.8 Camera height: 1.5 m Date and time: 01/03/023 18:12

2	4 3	6 7	5 1 <u>(</u>	0 9 8	

Legen	d						*
	Balmeanach	Operational Wind Farm	Consent Farm	ed Wind	n Planning Wind ⁻ arm	Scoping Wind Farm	e

- ___ - __ - __ - __ - __ -

*Glen Ullinish II Redesign expected to be submitted to ECU Spring 2025



View flat at a comfortable arm's length

Figure 7.29b Viewpoint 14: Totaig Balmeanach Wind Farm SEI © Crown copyright, All rights reserved (2023). Licence number 0100031673



 OS reference:
 119923

 Eye level:
 57.2 m

 Direction of view:
 110°
Nearest turbine: 14.26 km

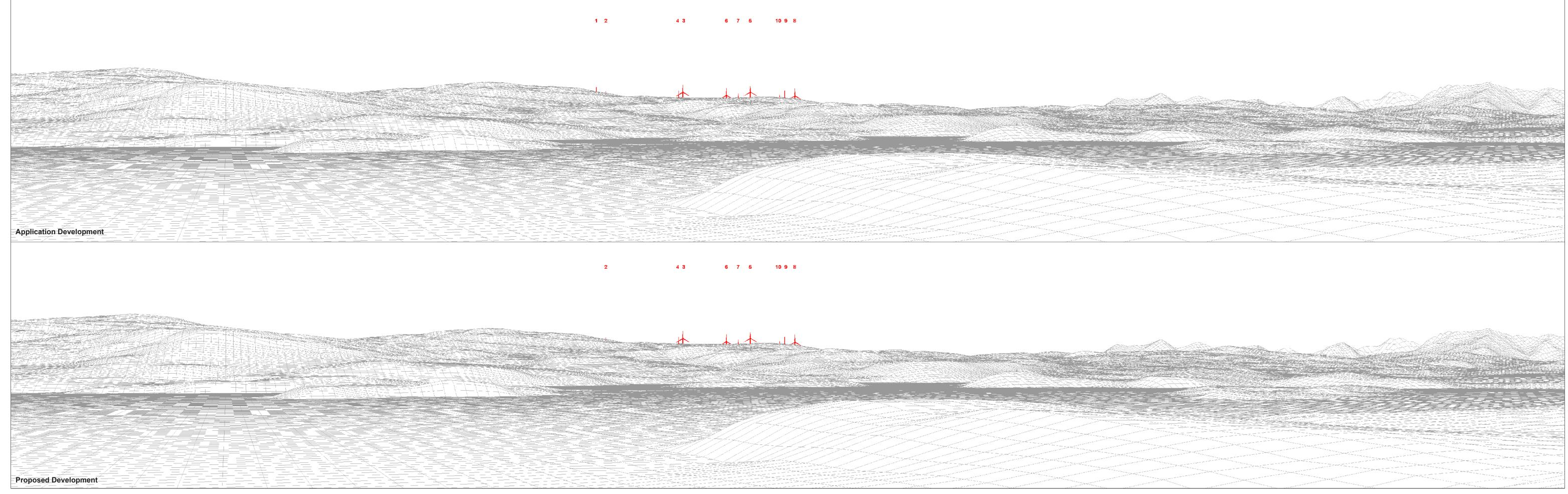
119923 E 850878 N 57.2 mAOD

Horizontal field of view:53.5° (planar projection)Principal distance:812.5 mm Paper size: Correct printed image size: 820 x 260 mm

812.5 mm 841 x 297 mm (half A1)

Nikon D750 50mm F1.8 Camera: Lens: Camera height: 1.5 m Date and time: 01/03/023 18:12

Figure 7.29c Viewpoint 14: Totaig Balmeanach Wind Farm SEI © Crown copyright, All rights reserved (2023). Licence number 0100031673



OS reference: 119923 E 850878 N Eye level: 57.2 mAOD Direction of view: 110° Nearest turbine: 14.26 km

Horizontal field of view: 53.5° (planar projection) 812.5 mm 841 x 297 mm (half A1) Principal distance: Paper size: Correct printed image size: 820 x 260 mm

۰				_	
				essent title	
				*	
	Legend Balmeanach	Operational Consented Wind Farm Farm	Wind In Planning Wind Farm	Scoping Wind Farm	*Glen Ullinish II Redesign expected to be submitted to ECLI Spring 2025

erational nd Farm	\frown	Consented Wind Farm		In Planning Wind Farm		Scoping Wind Farm	
----------------------	----------	------------------------	--	--------------------------	--	-------------------	--

*Glen Ullinish II Redesign expected to be submitted to ECU Spring 2025

Figure 7.29d Viewpoint 14: Totaig Balmeanach Wind Farm SEI © Crown copyright, All rights reserved (2023). Licence number 0100031673