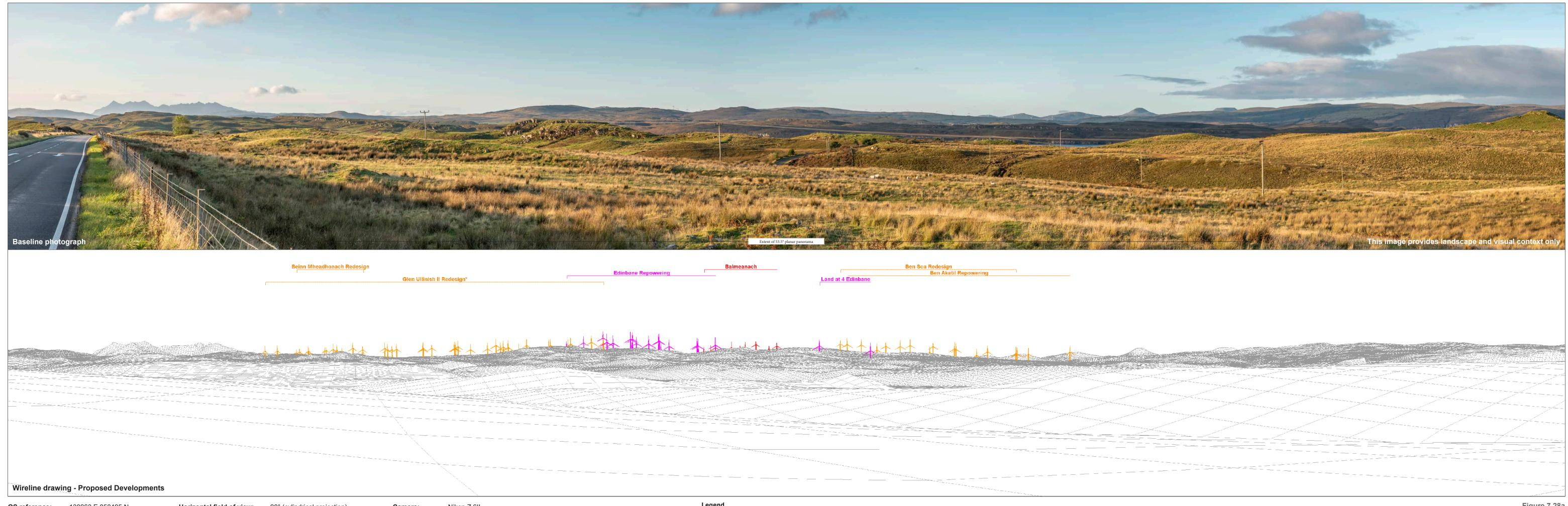


11223.00001.0401.0 VP Location Plan NS

© This drawing and its content are the copyright of SLR Consulting Ltd and may not be reproduced or amended except by prior written permission. SLR Consulting Ltd accepts no liability for any amendments made by other persons. Contains Ordnance Survey data © Crown copyright and database rights (2021) 0100031673. OS OpenData





OS reference: 138963 E 858495 N 52.1 mAOD Eye level: Direction of view: 205° Nearest turbine: 11.92 km

Horizontal field of view: 90° (cylindrical projection) Principal distance: . Paper size: Correct printed image size: 820 x 130 mm

522 mm 841 x 297 mm (half A1)

Nikon Z 6II Camera: 50mm f/1.4f Lens: Camera height: 1.5 m Date and time: 01/10/2019 08:22

	Balmeanach	Ben Sca Redesign	
Edinbane Repowering		Ben Aketil Repowering	
		Land at 4 Edinbane	
n data di kana di			
			majlla in the second
	· · · · · · · · · · · · · · · · · · ·		
	의의가 가격도 잘 깨끗하는 물람들을		
	Legend		*Glen Ullinish II Redesign
	Balmeanach Operation	nal Consented Wind In Planning Wind Scoping Wind Farm	expected to be submitted to
	Baimeanach Wind Far	rm Farm Farm Scoping wind Farm	ECU Spring 2025

Figure 7.28a Viewpoint 13: A87 road near Cuidrach Balmeanach Wind Farm SEI

© Crown copyright, All rights reserved (2023). Licence number 0100031673

Correct printed image size: 820 x 260 mm

Date and time: 01/10/2019 08:22

Nearest turbine: 11.92 km

10 7 4 2 9 6 3 8 5

Legend Balmeanach Operational Wind Farm Consented Wind Farm In Planning Wind Farm Scoping Wind Farm Scoping Wind Farm





*Glen Ullinish II Redesign expected to be submitted to ECU Spring 2025

View flat at a comfortable arm's length Figure 7.28b Viewpoint 13: A87 road near Cuidrach Balmeanach Wind Farm SEI © Crown copyright, All rights reserved (2023). Licence number 0100031673



Eye level: Direction of view: 205° Nearest turbine: 11.92 km

52.1 mAOD

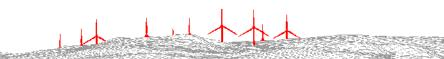
Principal distance: Paper size: Correct printed image size: 820 x 260 mm

812.5 mm 841 x 297 mm (half A1)

Nikon Z 6II Camera: 50mm f/1.4f Lens: Camera height: 1.5 m Date and time: 01/10/2019 08:22

Figure 7.28c Viewpoint 13: A87 road near Cuidrach Balmeanach Wind Farm SEI © Crown copyright, All rights reserved (2023). Licence number 0100031673

				10 7 4	2 96 3 18 5				
									~
Application Development									
	<u> </u>			10 7 4	2 9 6 3 8 5				
									the stand of the stand of the stand
Proposed Development									
OS reference: 138963 E 858495 N Eye level: 52.1 mAOD Direction of view: 205° Nearest turbine: 11.92 km	Horizontal field of view: Principal distance: Paper size: Correct printed image size	53.5° (planar projection) 812.5 mm 841 x 297 mm (half A1) 820 x 260 mm			Legend Balmeanach Operational Wind Farm	Consented Wind Farm	In Planning Wind Scoping Wind Farm	*Glen Ullinish II Redesign d Farm expected to be submitted to ECU Spring 2025	



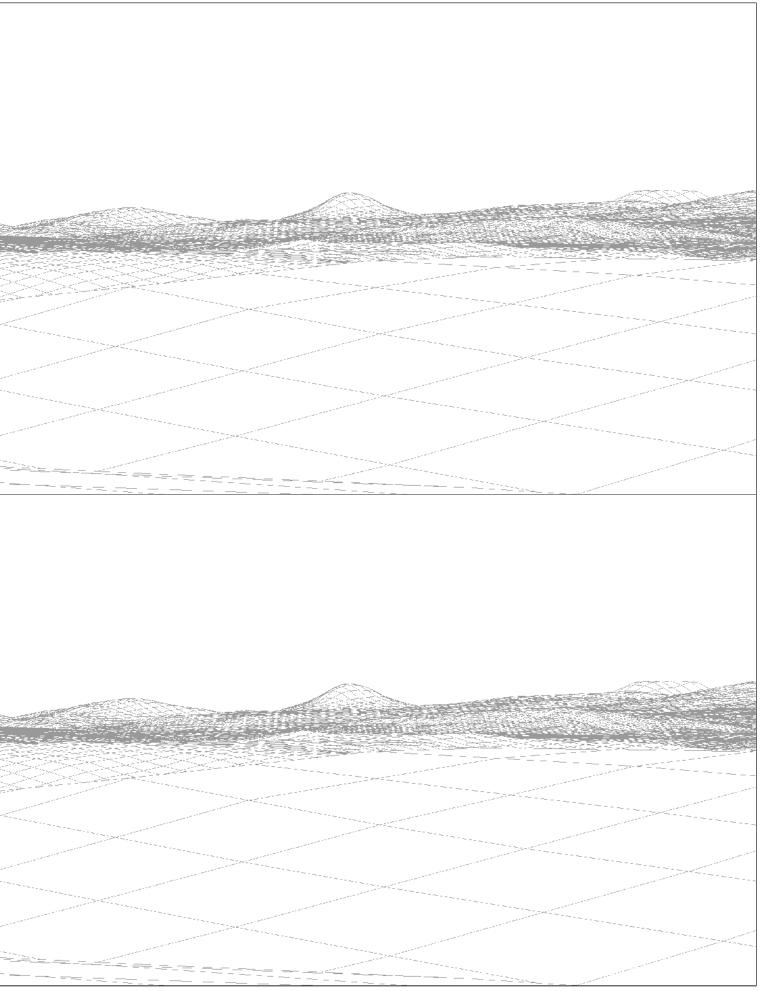


Figure 7.28d Viewpoint 13: A87 road near Cuidrach Balmeanach Wind Farm SEI © Crown copyright, All rights reserved (2023). Licence number 0100031673