

Extent of 53.5° planar panorama

Whitelee - 4.05km

Moorshield 3.17km



Wireline Drawing - Proposed Moorshield Turbines Shown In Red

Figure: 1.26a Viewpoint 7: Eastwood Golf Club

Moorshield Wind Turbines Landscape & Visual Assessment





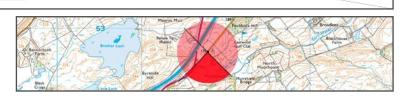



OS reference: Eye Level:
Direction of view: Distance to Development: 3.17km


251787 652720 181m AOD 180°

Horizontal field of view: Principal distance:

(90° cylindrical projection) Camera: 812.5mm Lens: Camera height: Date and time: Nikon D800 50mm (Nikon AF 50mm f/1.4) 1.5m AGL 01/10/2019 11:28







Wireline

Figure: 1.26c Viewpoint 7: Eastwood Golf Club

Moorshield Wind Turbines Landscape & Visual Assessment



View flat at a comfortable arm's length



OS reference: Eye Level: Direction of view: Distance to Development:

251787 652720 181m AOD 180° 3.17km

Horizontal field of view:
Principal distance:
Paper size:

Correct printed image size:

53.5° (planar projection) 812.5mm 841 x 297 mm 820 x 260 mm

Camera height: Date and time:

Nikon D800 50mm (Nikon AF 50mm f/1.4) 1.5m AGL 01/10/2019 11:28

wind2 \$\square\$ ARCUS

Figure: 1.26d
Viewpoint 7: Eastwood Golf Club

Moorshield Wind Turbines Landscape & Visual Assessment