


Contains Ordnance Survey data © Crown copyright and database rights (2021) 0100031673. OS OpenData



## Wireline drawing

 OS reference:
 132366 E 837918 N

 Eye level:
 43.5 mAOD

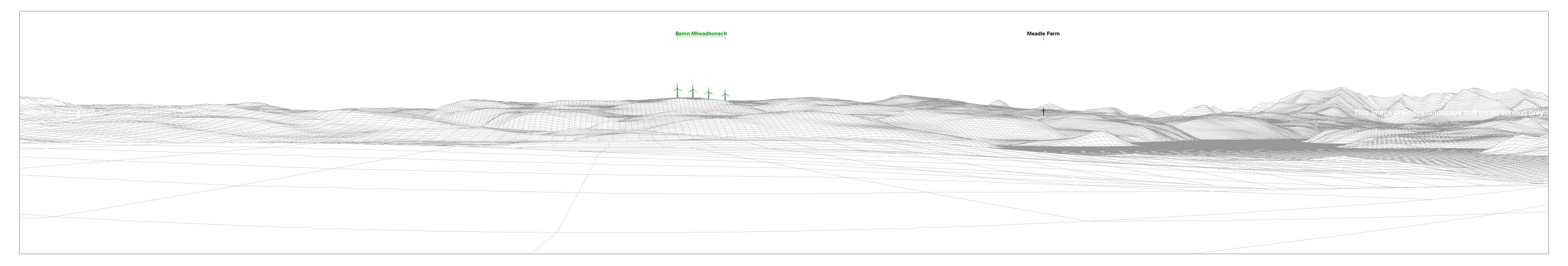
 Direction of view:
 10°

 Nearest turbine:
 8.05 km

Horizontal field of view:90° (cylindrical projection)Principal distance:522 mmPaper size:841 x 297 mm (half A1)Correct printed image size:820 x 130 mm

Legend					
Balmeanach	Operational Wind Farm	Consented Wind Farm	In Planning Wind Farm	In Planning OHL Pylon	In Planning OHL Lattic Tower

Figure 11.10a Viewpoint CH7: Ullinish Lodge, Chambered Cairn (SM903) Balmeanach © Crown copyright, All rights reserved (2023). Licence number 0100031673



## Wireline drawing

 OS reference:
 132366 E 837918 N

 Eye level:
 43.5 mAOD

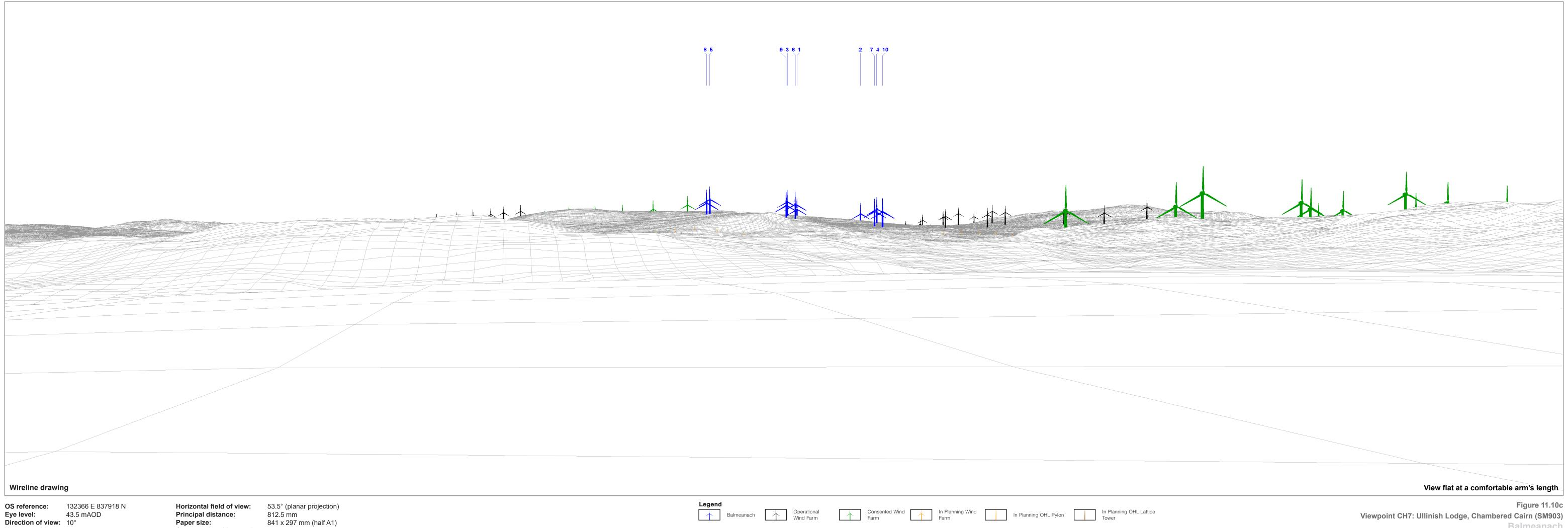
 Direction of view:
 100°

 Nearest turbine:
 8.05 km

Horizontal field of view:90° (cylindrical projection)Principal distance:522 mmPaper size:841 x 297 mm (half A1)Correct printed image size:820 x 130 mm

Legend					
Balmeanac	h Operational Wind Farm	Consented Wind Farm	In Planning Wind Farm	In Planning OHL Pylon	In Planning OHL Lattice Tower

Figure 11.10b Viewpoint CH7: Ullinish Lodge, Chambered Cairn (SM903) Balmeanach © Crown copyright, All rights reserved (2023). Licence number 0100031673



Direction of view: 10° Nearest turbine: 8.05 km

841 x 297 mm (half A1) Paper size: Correct printed image size: 820 x 260 mm

© Crown copyright, All rights reserved (2023). Licence number 0100031673